

June 20, 2023

7//////

Downtown Estes Loop

- 1. Introductions
- 2. Public Information
- 3. Project Overview
- 4. Construction Progress
- 5. Upcoming Work
- 6. Traffic Plans
- 7. Questions / Breakout Plans

Meeting Agenda

1. Introductions

HOCHTIEF Company

FLATIRON







COLORADO

Department of Transportation



Construction Team

- Justin DuMond
- Joe Buschman
- Frank Stetson
- Cody Pyette
- Mitch Menard
- Thomas Draper

Project Manager

General Superintendent

Structures Superintendent

Project Engineer

Field Engineer

Field Engineer

Our Ongoing Commitment





Beyond delivering outstanding projects, Flatiron people demonstrate ongoing commitment to safety and learning, sustainability, our clients and partners, and the communities where we live and work.







Construction Oversight



James Kerrigan

Construction Operations Engineer

Neil Ogden

Project Manager

Chris Offe

Project Engineer

Isaiah Norman

Assistant Project Engineer

Town of Estes Park

- Greg Muhonen
- Kate Miller

Public Works Director

Public Information Manager





Colorado Department of Transportation (CDOT)

James Usher CDOT Region 4 Program Engineer

Gina Fox CDOT Region 4 Resident Engineer

Mike Keen CDOT Project Engineer

FLATIRON

2. Public Information



Public Information Management

Lynn Martens

Public Information Manager

Hanna Martens Assistant / Alt. PIM

Public Information Manger Scope

- Phone and Email Support
 - 24hr Phone number
 - Email monitoring
- Project Website
- Communication with Stakeholders
 - Town email contact list
- Project Flyers
- Press Releases

Project Website

www.DowntownEstesLoop.com

Project Updates:

Weekly Travel Impacts:

Motorists

Pedestrians Bikers and Bus riders

Parking

Work Schedules

Frequently Asked Questions

Stay Connected

Email: PublicInfoCO@gmail.com

Hotline: (970) 880-2373

Project Website

Project Updates

Tuesday, June 20: A community meeting for the Downtown Estes Loop Project will be held on Tuesday, June 20 from 4 p.m. to 6 p.m. in the Estes Park Town Hall Board Room at 170 MacGregor Avenue. A presentation will be given by the prime contractor, Flatiron Constructors, Inc. Break out tables to answer individual questions will then be staffed with the prime contracting team and all the project partners including the Federal Highway Administration Central Federal Lands Highway Division, the Town of Estes Park and the Colorado Department of Transportation.

Week of June 19: Xcel Energy's contractor, Mears, will continue to work in the area with intermittent one-lane closures. Flatiron Constructors, Inc. will continue to work on W. Riverside Drive doing storm sewer, sidewalk, curb and gutter. At Crags Drive, excavation will continue for the new retaining wall and sub-grade as well as work on the joint trench.

Thursday, June 15 (11 a.m.) — Xcel Energy's contractor, Mears, hit a gas line on E. Riverside Drive. The extend is unknown at this time but the road is closed until further notice. **(2:00 p.m.)** — E. Riverside Drive is currently open in a one-way configuration with flaggers.

FLATIRON

3. Project Overview

Site Map Begin Moraine Ave West Station 100+82 Moraine West HCL CO FLAP US36(1) Downtown Estes Park Loop Begin Crags Dr Station 401+00 Crags Dr HCL End Crags Dr Station 402+48 Crags Dr HCL End Moraine Ave West Station 105+34 Moraine West HCL Moraine Southbound Bypass (See Sheet C-07) Begin Rockewell St End Moraine Ave North Station 212+52 Moraine North HCL Station 600+42 Rockwell HCL Begin Moraine Ave North Station 199+91 Moraine North HCL -Moraine Ave Begin East Elkhorn Ave Station 250+34 East Elkhorn HCL Begin Riverside Dr Station 500+21 Riverside Dr HCL E. Riverside Dr. C-13 Staging Area - Drop Structure Existing Ivy Bridge to be removed End Riverside Dr Station 517+96 Riverside Dr HCL End Rockewell St Station 605+48 Rockwell HCL Riverside Bridge U.S. DEPARTMENT OF TRANSPORTATION FEDERAL HIGHWAY ADMINISTRATION End East Elkhorn Ave CENTRAL FEDERAL LANDS HIGHWAY DIVISION Station 258+48 East Elkhorn HCL SITE MAP

DOWNTOWN LOOP

Bid-Build: Contract Type

Delivery Agency: FHWA Central Lands

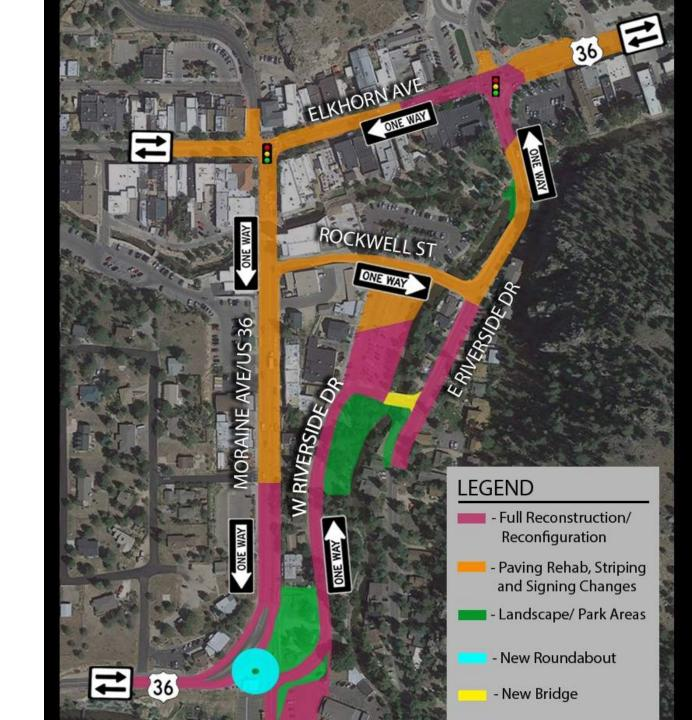
Owner: Town of Estes Park and CDOT

Contractor: Flatiron Constructors, Inc.

Estimated Value: \$27.057 Million

Notice to Proceed: December 2022

Estimated Completion Date: January 2025



Moraine Ave. / Crags Dr. / W. Riverside Dr.

Roundabout

New roundabout Construction with westbound dedicated through-lanes Landscaping Enhancement Island Westbound trail access



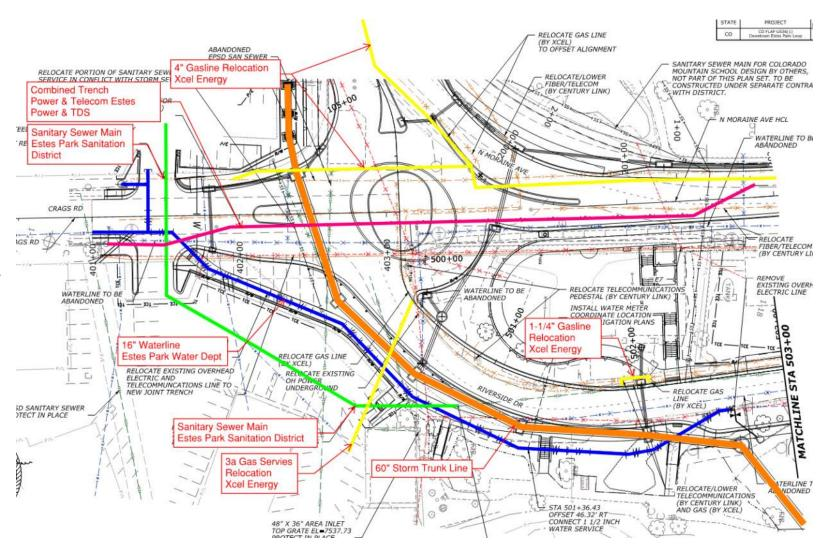
Source: AECOM 2016

4. Construction Progress

Completed Work

Start – February 2023

- Utility Relocations:
 - 16" Waterline
 - Sanitary Sewer Main
 - 60" Storm Trunk
 - 4" Gas Line
 - Combined Trench Power & Fiber



Utility Work

- 60" Elliptical Storm Pipe
- 16" Waterline
- 10" Sanitary Sewer



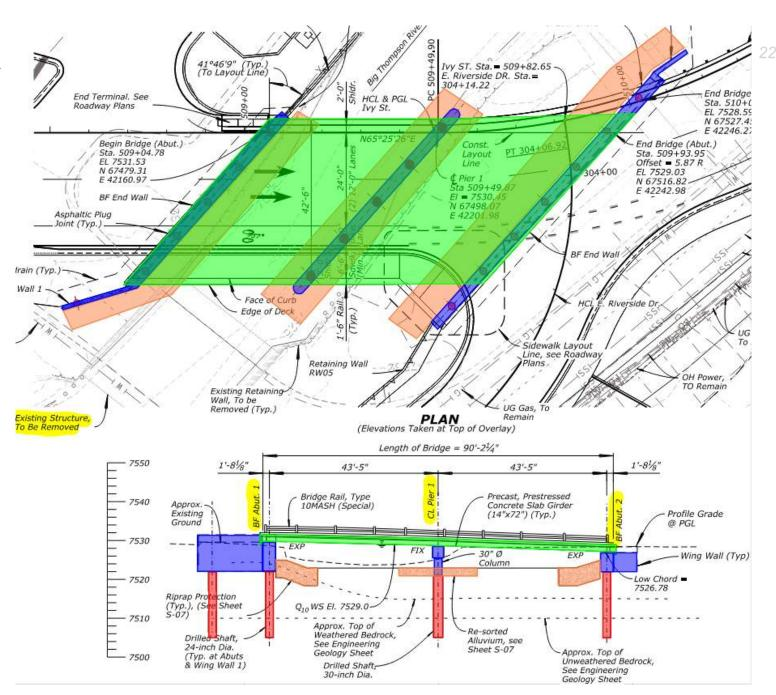






Start – February 2023

- Ivy St. Bridge Work
 - 24" & 30" Drilled Shafts
 - Ivy St. Bridge Demo
 - Abutments 1 & 2
 - Center Pier 1
 - 14" Precast Girders
 - 5" Concrete Bridge Deck




Ivy St. Bridge

- 24" Abutment Drilled Shafts
- 16" Precast Box Girders
- 2- Span Bridge Opening









Ivy St. Bridge

- River Diversion March '23
- 30" Center Pier Drilled Shafts
- West Abutment Backfill May '23





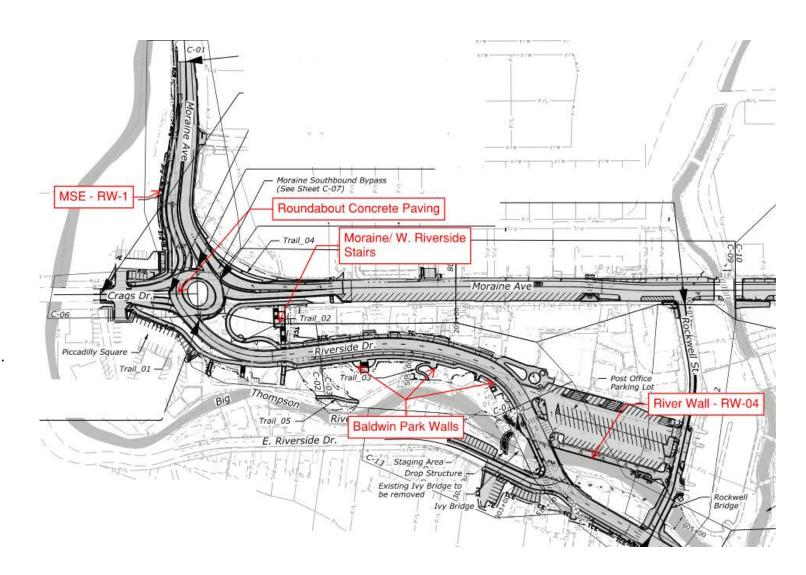
FLATIRON

5. Upcoming Work

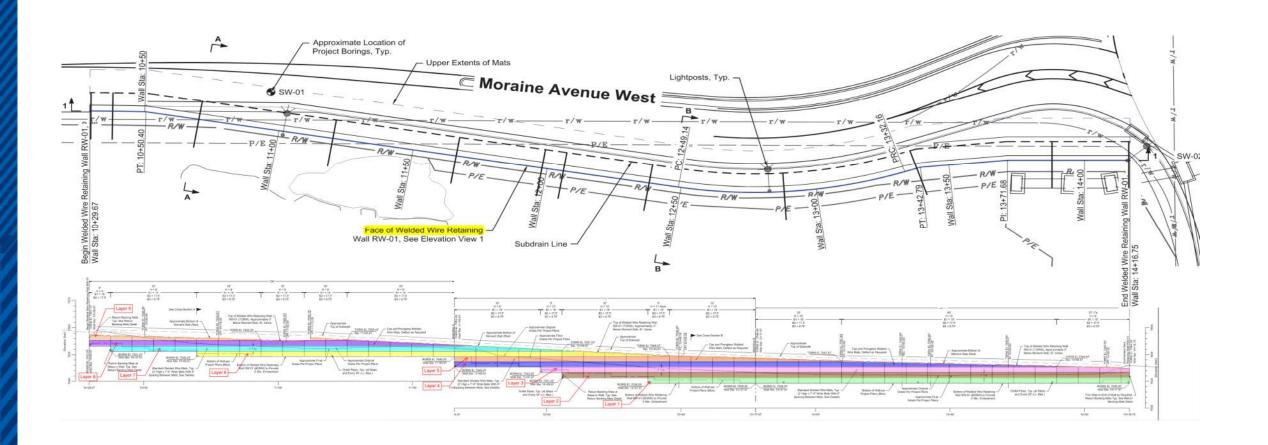
Phase 2 Construction

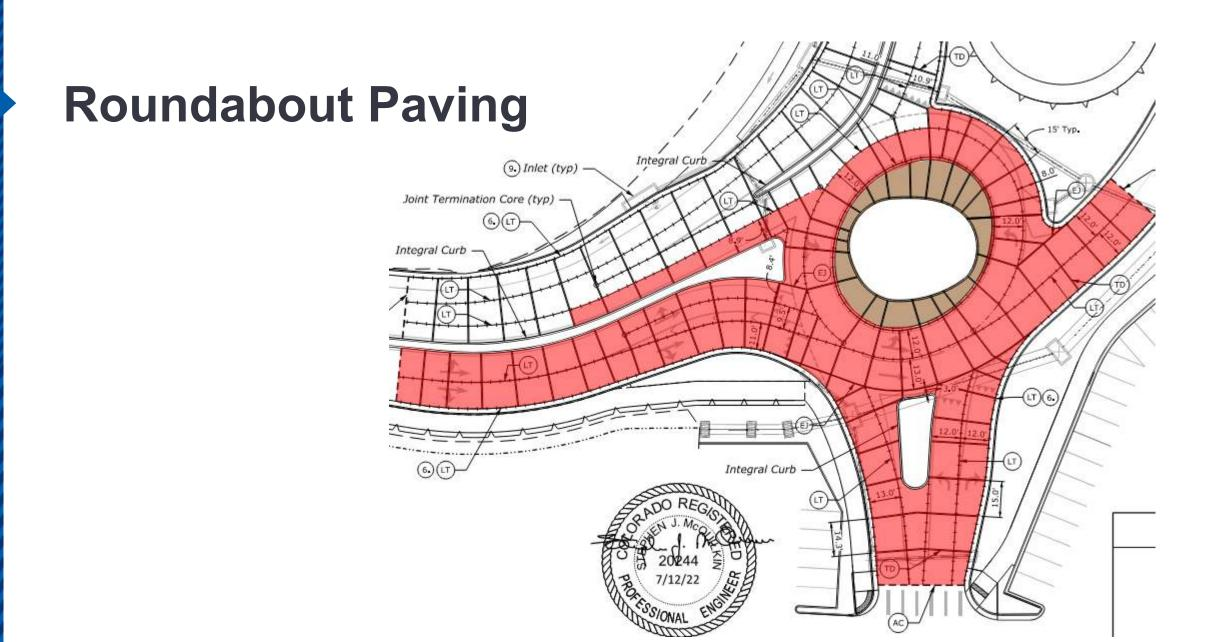
Start – July 2023

- MSE Wall: RW-1 along Fun City
- Roundabout Concrete Paving
- Baldwin Park Retaining Walls
- Moraine Ave. / W. Riverside Stairs
- River Wall: RW-4 Ivy St. to Rockwell St.

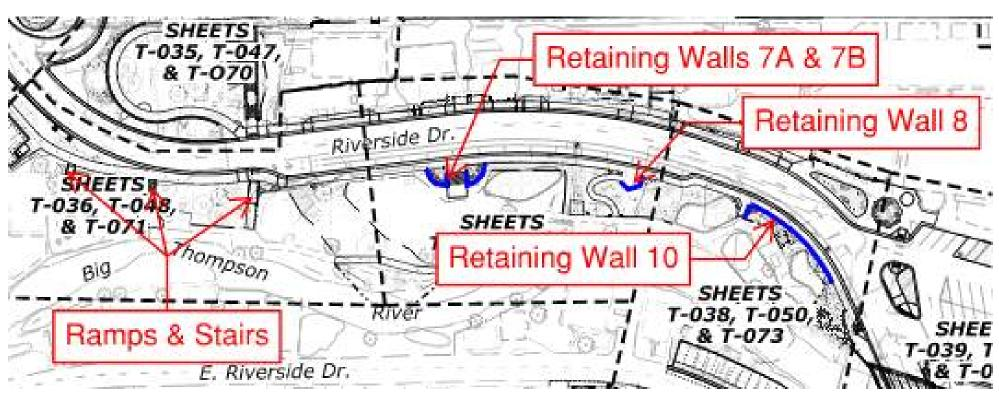


MSE Wall – RW1

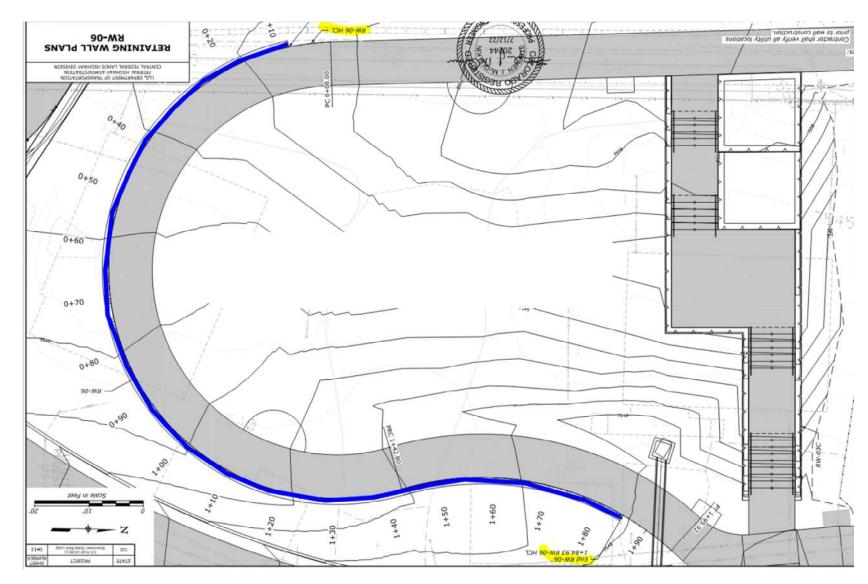




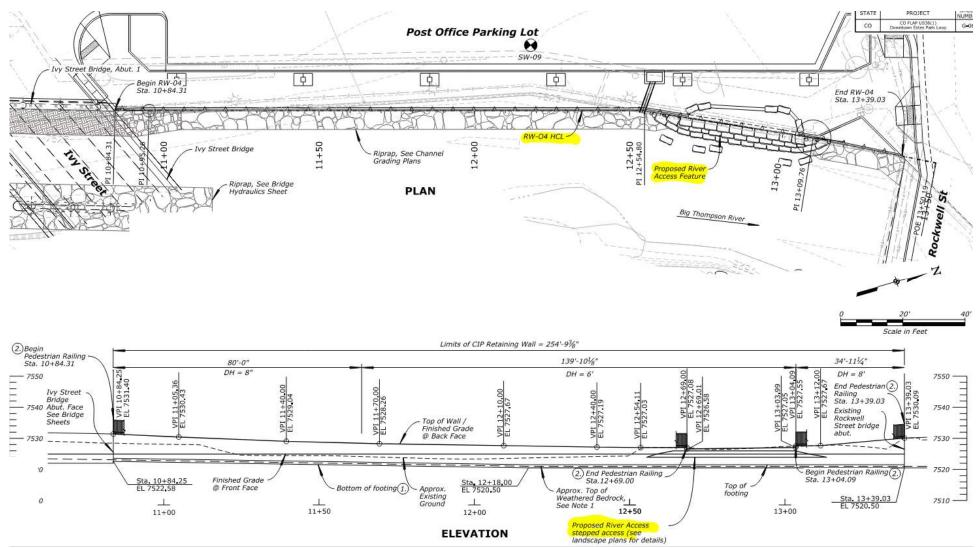
Baldwin Park Retaining Walls & Stairs



Moraine / W. Rockwell Stairs & RW-06



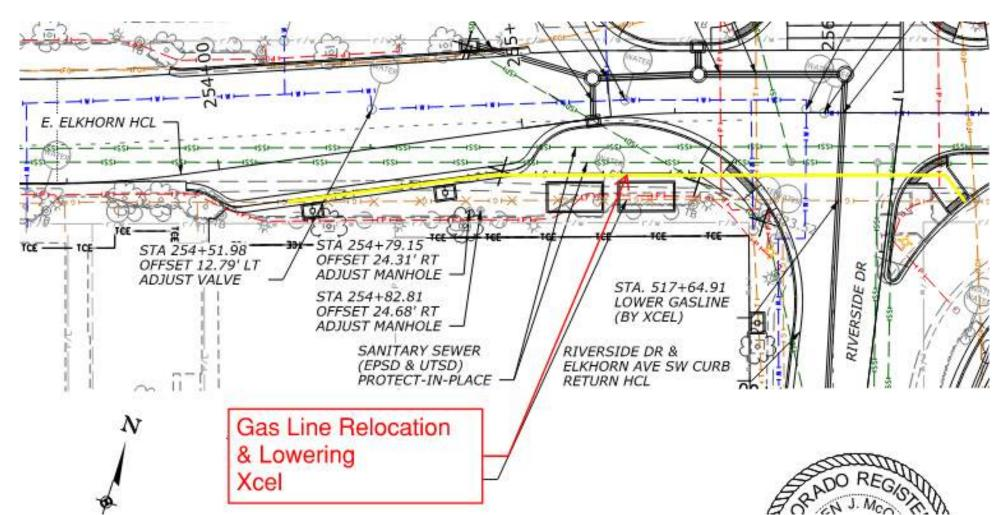
Riverwalk Access Ivy St. to Rockwell St



Phase 3 Construction

Start – July 2023

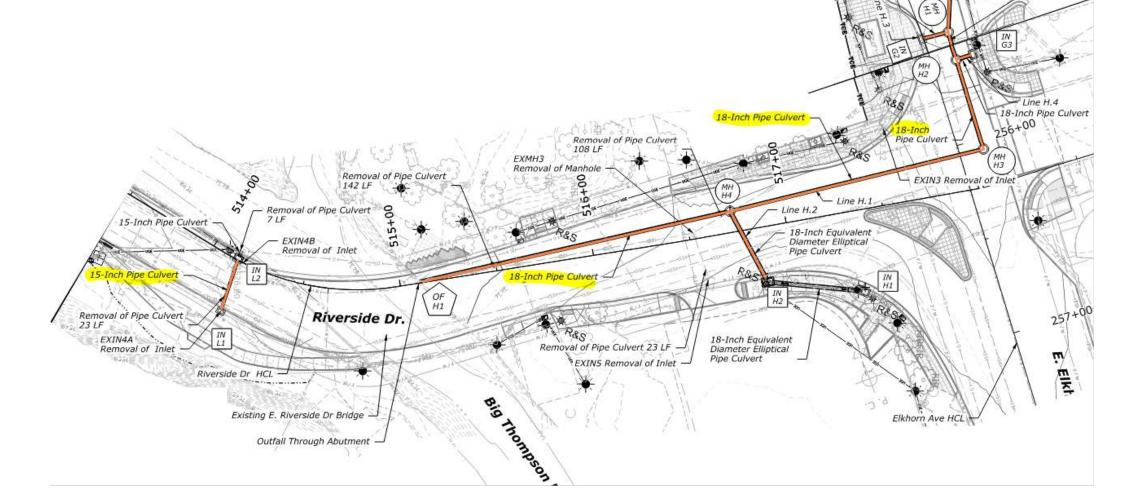
Elkhorn Gas Line Relocation (Xcel) - Nights



Phase 3 Construction

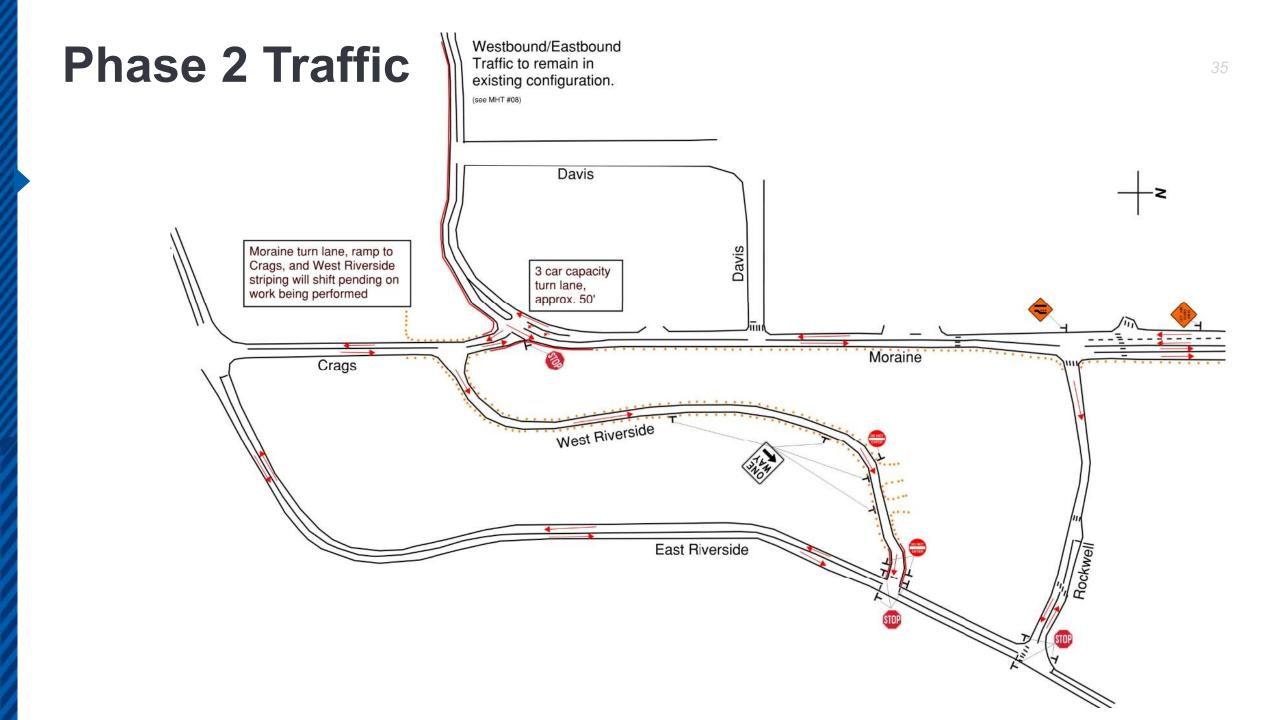
Start – August 2023

• Riverside Dr. 18" Storm Line - Nights

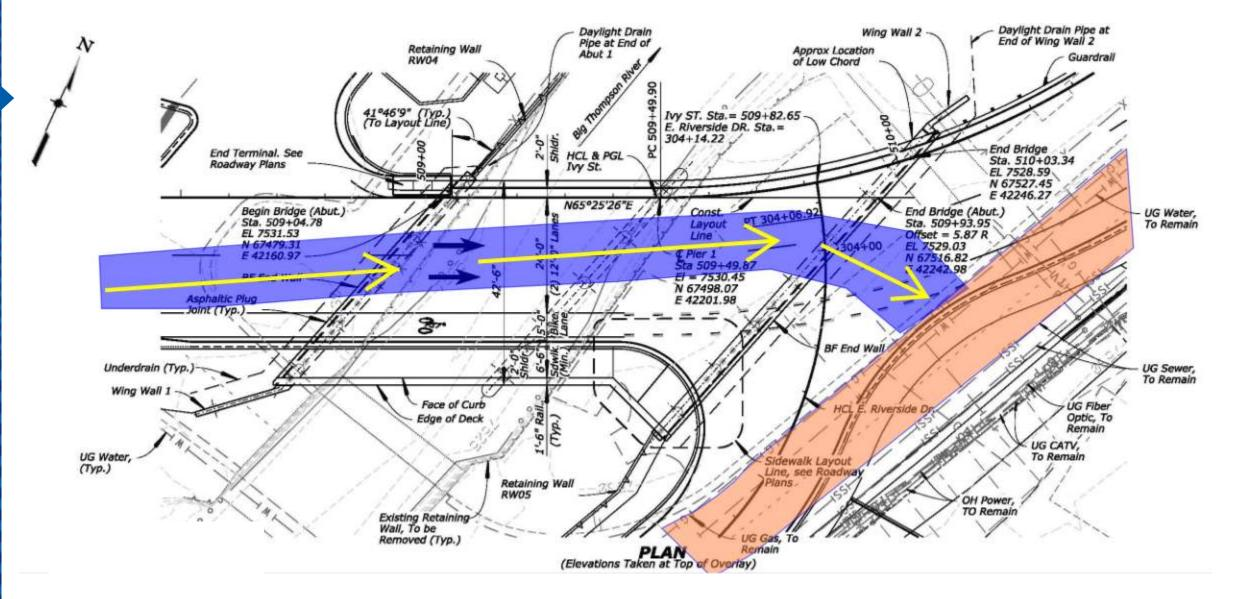



FLATIRON

6. Traffic Plans



Phase 2 Traffic - Riverside Intersection





Questions

Home Project Updates FAQs Connect

Breakout Plans:

- Site Map
- Roundabout Paving
- Storm line Elkhorn & Riverside Phase 2 -Traffic Plan

Stay Connected

Email: PublicInfoCO@gmail.com

Hotline: (970) 880-2373

www.DownTownEstesLoop.com